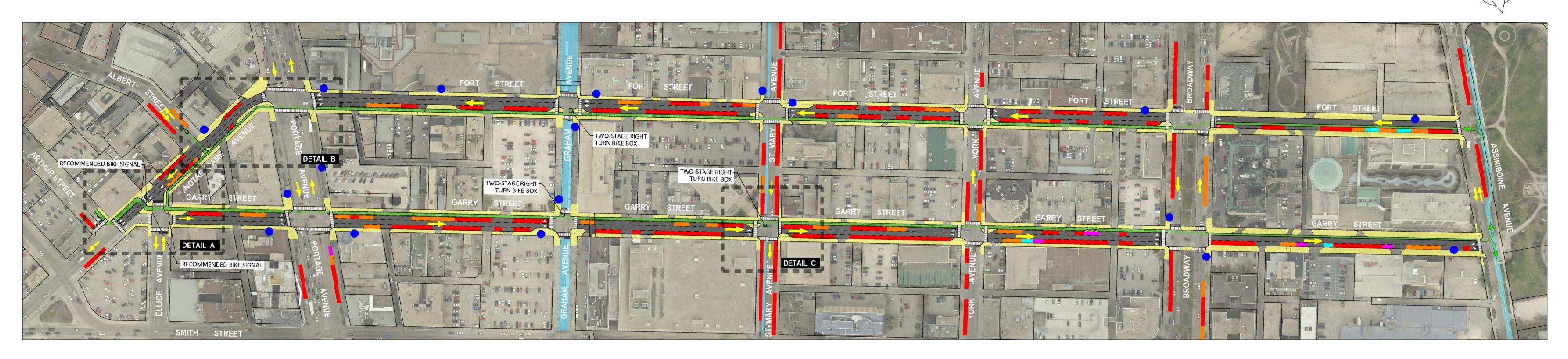
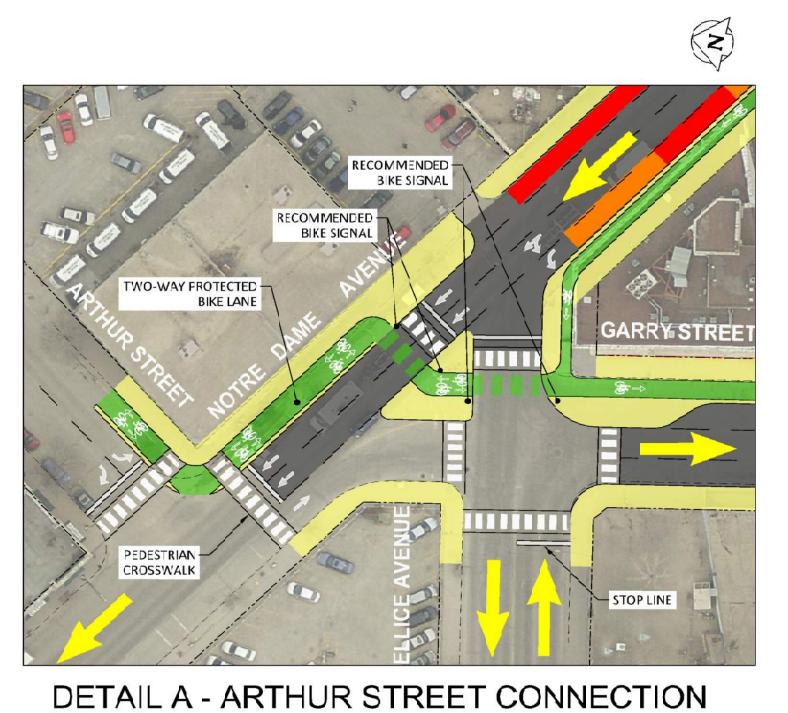
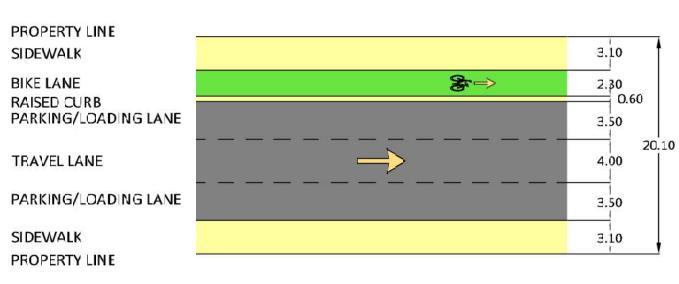
OPTION 3 ONE-WAY WIDE LEFT SIDE PROTECTED BIKE LANES ON FORT & GARRY STREETS







FORT STREET AND GARRY STREET NORTH OF BROADWAY

NTS

*ALL DIMENSIONS ARE TO THE BACK OF THE CURB (TYPICAL FOR ALL SECTIONS)

FORT STREET SOUTH OF BROADWAY NTS

SIDEWALK PROPERTY LINE

TRAVEL LANE **BIKE LANE** PARKING/LOADING LANE

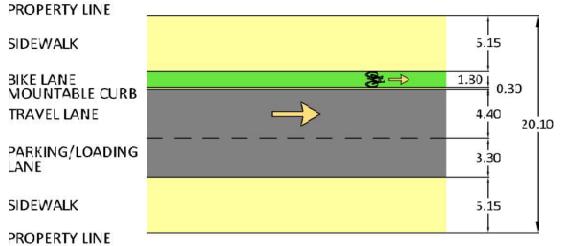
PROPERTY LINE SIDEWALK

5.15 4.80 2D.1C 2.00 3.00

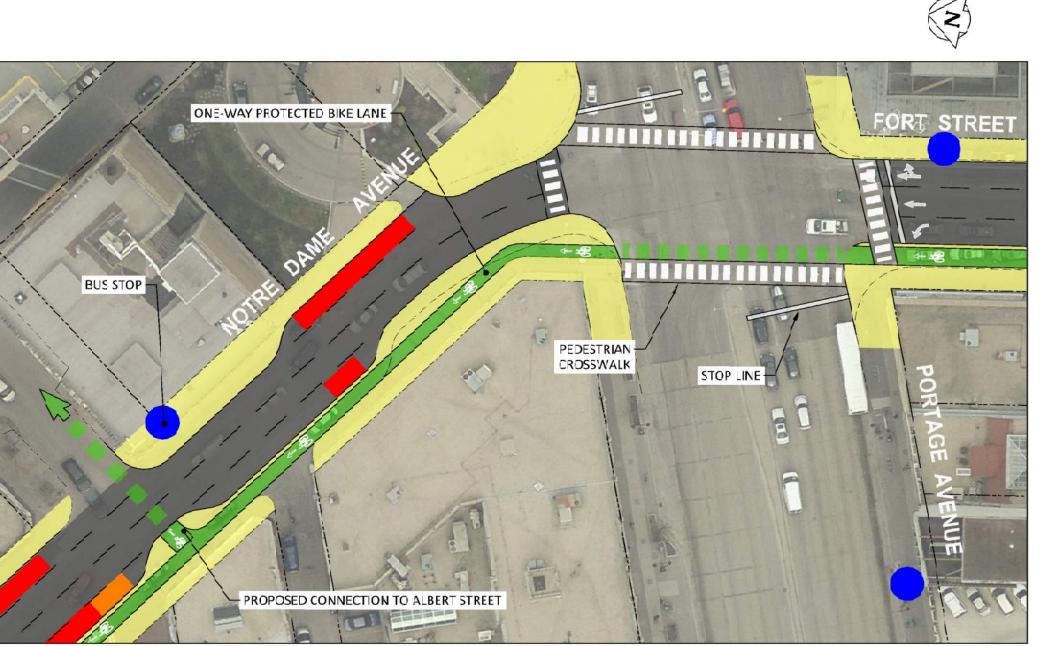
GARRY STREET SOUTH OF BROADWAY NTS

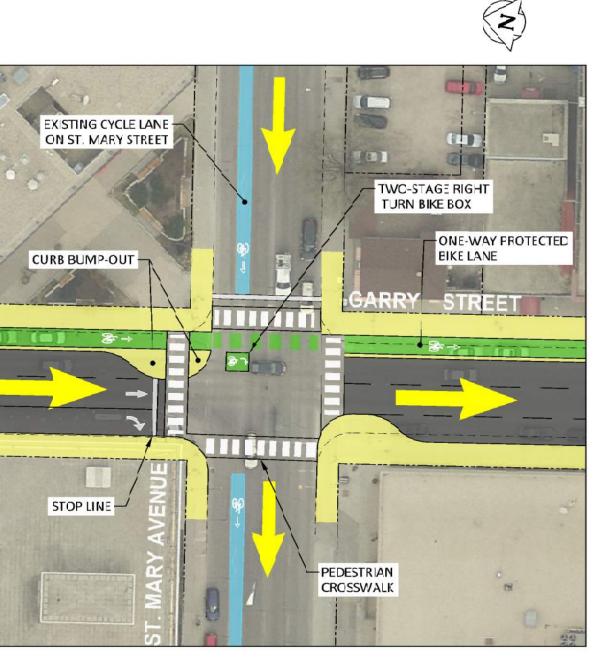
BIKE LANE MOUNTABLE CURB TRAVEL LANE PARKING/LOADING LANE SIDEWALK PROPERTY LINE

SIDEWALK



DETAIL B - FORT STREET AT PORTAGE AVENUE





DETAIL C - GARRY STREET AT ST. MARY AVENUE



LEGEND:

PROPOSED SIDEWALK AND BOULEVARD PROPOSED BIKE LANE PROPOSED TRAVEL LANE PROPOSED PARKING PROPOSED ACCESSIBLE PARKING PROPOSED LOADING PROPOSED ACCESSIBLE LOADING PROPOSED CONNECTION EXISTING BIKE FACILITY EXISTING BUS STOP

